



FORT ERIE


COMMUNITY PROFILE

TABLE OF CONTENTS

Message From the Mayor4
Strategic Location 5
General Demographics 6
Transportation Infrastructure7
Employment Industries and Top Employers8-9
Employment Rates and Commuting Flow10
Fort Erie Real Estate and Property Taxes11
Education
ncentives14-15
nvestments and Projects16-17
Fort Erie: A Community of Communities
Top 10 Things to do in Fort Erie20-21
Notes22-23

Copyrighted 2023 by Fort Erie Economic Development & Tourism Services. While every effort is made to ensure accuracy of information in this guide, Fort Erie Economic Development & Tourism Services cannot be responsible for any errors or omissions.

Message from the Mayor



Fort Erie is strategically located in the heart of one of North America's busiest economic trade corridors and boasts bottom-line advantages and an open-for-business attitude. Niagara's cost of doing business makes it one of Ontario's most competitive centers for business with an unparalleled network of infrastructure for accessing North American and international markets.

Fort Erie bolsters competitive tax advantages and effective, sustainable infrastructure, all of which fosters productivity and growth. When compared to other major border towns, Fort Erie's property tax rates for residential, commercial office, commercial shopping, and large industrial are consistently top performers.

Prominent local, national and multi-national companies have set up shop in Fort Erie, all strategically positioned for further success and expansion thanks to our enviable location. From manufacturing and technology to commercial retail and knowledge-based sectors, Fort Erie is growing business, profits and a stellar reputation.

Fort Erie's sectors fuel economic growth and draw in talent to work and live in our thriving community, which can be enjoyed by residents of all ages.

Fort Erie bridges big city entrepreneurial opportunities with small-town charm and lifestyle. Quality of life is incomparable with its strong values, a dynamic work environment and easy access to modern amenities complemented by small-town ambience, warmth and welcome. Along with an array of historical sites, natural beauty and beaches, recreational trails, excellent fishing, birding and cycling, and a gateway to Buffalo via the Peace Bridge, there's even more. Fort Erie has a number of historic vital communities – Bridgeburg, Old Fort Erie, Crescent Park, Ridgeway, Stevensville, Black Creek-Douglastown and Crystal Beach – that contribute to the town's vibrancy and feature an array of commerce, professional services and exciting galleries, shops, and eateries.

Fort Erie's communities have shared in the residential boom that has characterized the Golden Horseshoe real estate market over the past decade, and are experiencing record growth every year. In fact, the Town continues to see high residential and commercial development with over \$106 million in residential building value, and \$3.8 million in commercial value as of Fall 2022.

A wealth of information awaits you on the following pages and we hope that you come to share our vision of Fort Erie becoming a growing, prosperous, connected community of choice.

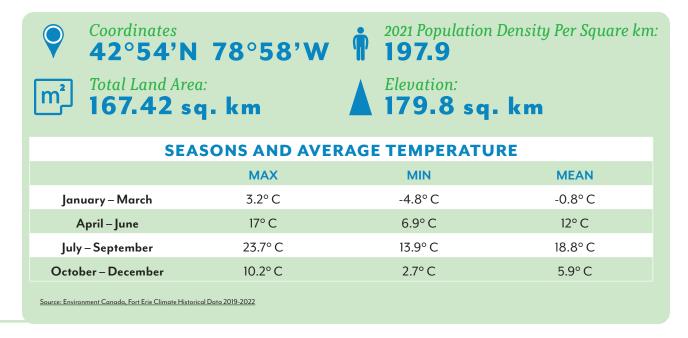
Yours very truly,

Wayne H. Redekop, Mayor

STRATEGIC LOCATION

Fort Erie's location is its greatest strategic advantage – with a market of 135 million people accessible within 500 miles.





FORT ERIE COMMUNITY PROFILE

GENERAL **DEMOGRAPHICS**

AGE DEMOGRAPHICS

AVERAGE AGE:

47 YFARS OLD

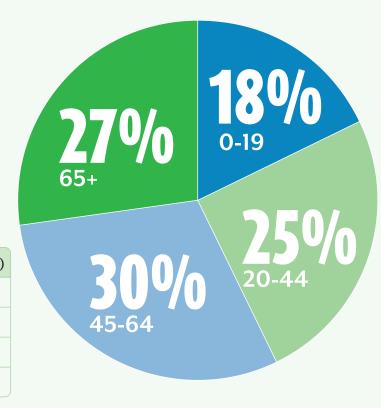


POPULATION (2021):

32,901

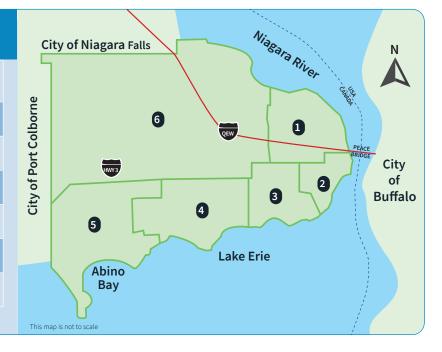
*Source: Statistics Canada, 2022

AGE(YRS)	TOTAL (#)	TOTAL (%)
0-19	6,026	18%
20-44	7,955	25%
45-64	9,950	30%
65+	8,970	27%



POPULATION OF FORT ERIE

Ward	Community	Population (2021)
1	Bridgeburg	5,438
2	Southend	5,879
3	Crescent Park	5,172
4	Ridgeway	5,280
5	Crystal Beach	5,621
6	Stevensville / Douglastown Black Creek	5,511
Total Population: 32,901		



TRANSPORTATION INFRASTRUCTURE

PEACE BRIDGE: As of October 2022, 2.4 million vehicles crossed the Peace Bridge.

The Peace Bridge is the second busiest border crossing between the United Strates and Canada.
\$40 billion in trade crosses every year.

*Source: Peace Bridge Authority, 2022

The Peace Bridge Authority and Canada.



RAIL: Fort Erie is one of only two communities in Niagara that has a Class One railroad with a border crossing.



AIRPORTS: Fort Erie is located within a 100km radius from six international airports, the closest being the Buffalo Niagara International Airport within a 25 minute drive and Toronto Pearson International Airport within an hour and 20 minute drive.



LOCATED ON THE QEW: The 400-series highway starts at the Peace Bridge with 138km from Fort Erie leading straight to Toronto.



PUBLIC TRANSIT: Fort Erie Transit provides a local and affordable public transportation system that connects Fort Erie to its various communities and to neighbouring municipalities throughout the Niagara region via Niagara Region Transit.



ON-DEMAND TRANSIT: Fort Erie has an On-Demand Transit service that serves the entire community using point to point pick up in the urban areas and address points in the rural areas. Transit operates Monday – Saturday, 6am-9pm, excluding Holidays/Sundays.



SPECIALIZED TRANSIT: Niagara Specialized Transit offers specialized transit to individuals that live within the Niagara region and are travelling from municipality to municipality. Individuals must have a disability that prevents them from using conventional transit and all trips within Niagara and to the Hamilton Transfer Hub are a flat fee (one way).



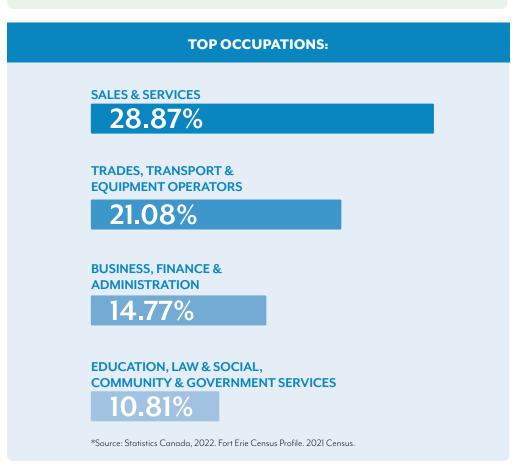
GO TRAIN: Year round, seven days a week, GO services have been extended to St. Catharines and Niagara Falls. The Niagara Falls GO Train Station is less than a 30 minute drive from Fort Erie.



NEXUS: For only \$50 USD, Canadian and U.S. residents can get a five-year membership that allows pre-screened travelers expedited processing when entering the U.S. and Canada via land, air and water.

EMPLOYMENT INDUSTRIES AND TOP EMPLOYERS

TOP EMPLOYMENT INDUSTRIES: Retail Trade 12.44% Health Care & Social Services 11.70% Manufacturing 10.80% Construction 9.49% Accommodation & Food Services 8.55% Transportation & Warehousing 6.47% *Source: Statistics Canada, 2022. Fort Erie Census Profile. 2021 Census.



EMPLOYMENT INDUSTRIES AND TOP EMPLOYERS



Safari Niagara

Airbus Helicopters Canada

EMPLOYMENT RATES & COMMUTING FLOW

PARTICIPATION RATE: 54.8% OF THE WORKING POPULATION IN 2021, 7,675 WORKED FULL TIME AND UNEMPLOYMENT RATE: 15.4% *Source: Statistics Canada, 2022. Fort Eric Census Profile. 2021 Census.

WHERE FORT ERIE'S WORKFORCE **COMMUTES FROM:** Place of Residence (Top 5) Data is presented in numbers 680 S *Source: Statistics Canada, 2022. Commuting Flow from Geography of Residence to Geography of Work.



FORT ERIE REAL ESTATE & PROPERTY TAXES



EDUCATION

ATTAINMENT LEVELS 70.180/O of Fort Erie residents between the ages 25-64 have a post-secondary education.

*Source: Statistics Canada, 2022. Fort Erie Census of Population, 2021, Catalogue no. 98-500-X2021013.



Greater Fort Erie Secondary School (GFESS): GFESS opened its doors to 850 students in September 2017, and has grown to over 1,000 students. GFESS features technology program facilities including: culinary arts, cosmetology and aesthetics, design technology, construction, communications, health care, electrical, automotive, and manufacturing. GFESS is also home to the Meridian Centre of the Arts, a 500-seat theatre that is available to the community and user groups.

Fort Erie International Academy (FEIA):

FEIA is a beautiful Canadian G7-12 private boarding school. The institution opened its doors to students in 2019 and continues to strive for academic and athletic excellence while also having a rich and diverse student body. The campus is also home to the Canadian Institute of Technology and Trades (CITT), which offers diplomas in various fields and has established pathway programs with FEIA, Seneca College, Lakeland College and the Academy of Learning Career College. Additionally, in 2022, FEIA opened its first ever childcare centre which is located on campus. The centre takes great care in creating a learning environment that reinforces a child's independence and natural drive toward self-development.





Niagara Christian Collegiate (NCC): Located along the Niagara River Parkway, and situated on more than 120 acres of nurturing rural beauty, NCC is home to local and international secondary school students. They offer full dormitory boarding and home-stay options during the academic school year, summer programs and camps, as well as traditional day-student programs for middle and secondary school (grades 6-12).

Brock University: Established in 1964, Brock is home to more than 19,000 students and seven faculties. Brock boasts academic excellence and cutting-edge research and development in world class facilities. Unique programs that Brock is well known for: Concurrent Education, Game Design, Public Health, Sport Management, Cool Climate Oenology and Viticulture Institute, Institute for Scientific Computing, Environmental Sustainability Research Centre and the CPA/Goodman Institute for International Issues in Accounting.

Niagara College: Established in 1967, Niagara College operates two campuses in Welland and Niagara-on-the-Lake. More than 10,500 full-time students study in over 130 diploma, graduate certificate, apprenticeship and Bachelor's Degree programs, and more than 3,000 part-time students register each year. Niagara College is well known for: Southern Ontario Network for Advanced Manufacturing and Innovation, Canadian Food & Wine Institute, Agriculture & Environment Innovation Centre.

Proximity to Schools in Buffalo: Prominent private schools include Buffalo Seminary, Nichols School and St. Gregory the Great School*. University of Buffalo is a Research I school, ranked #1 among public universities in New York State and is ranked in the top 40 public universities of the nation, while Canisius, Medaille and D'Youville Colleges are popular destinations for many Canadians enrolling in teaching programs.


INCENTIVES

Downtown Core Area Community Improvement Plan (CIP):

Fort Erie offers commercial façade, signage and residential intensification grant programs for the Downtown Core Areas of Bridgeburg, Ridgeway, Stevensville, and the Southend-Riverwalk.

• Commercial Façade Improvement
Grant: Enhancing commercial and
mixed-use downtown core areas can
strengthen the community, and attract
commerce and tourism activity.
Matching grants of up to \$40,000
from the Town and the Region can be
applied to improve the front facing
exterior of a commercial or core
mixed-use property.

- Commercial Façade Signage Grant: Improving business signage can help complement building character and the downtown atmosphere. Matching grants of up to \$2,000 from the Town and the Region can be applied for to improve the business signage of a commercial or core mixed-use property.
- Residential Creation and Intensification Grant: There are opportunities to develop residential apartments in commercial and core mixed-use areas. Matching grants from the Town and the Region can be applied for to support in the creation of up to 4 new residential units for a commercial or core mixed-use property.





Brownfield Community Improvement Plan (CIP):

- Environmental Site Assessment Grant (ESA): Developing a site that has been used for industrial or commercial purposes in the past can drive the need for environmental studies and assessments. Matching grants of up to \$13,000 per study and up to \$20,000 per property are available to help offset the price of eligible studies.
- Brownfield Tax Assistance Program (TAP): Developing a brownfield site is an investment in Fort Erie. Eligible projects may qualify for a cancellation of part or all of municipal and education property taxes during remediation or redevelopment for up to five years.
- Brownfield Tax Increment Grant:
 Redeveloping a brownfield site will
 undoubtedly increase its property
 value over time. Grants are available
 for eligible projects through the local
 and Regional incentive programs. TIG
 provides an annual grant that
 reimburses 60% to 100% (based on
 smart growth principles and LEED) of
 the municipal property tax increase
 created by the new development. The
 annual grant lasts up to 10 years, or
 until the grant payments equal the
 total eligible costs.

INCENTIVES

Niagara Gateway Economic Zone and Centre Community Improvement Plan (Gateway CIP):

Receive property tax reductions between 40% and 100% for five to ten years and grants toward Regional Development Charges for eligible projects in Fort Erie.

Niagara's Development Charges Reduction

Program: Receive a major financial incentive in designated exemption areas or central areas as well as in brownfield sites in urban areas. Businesses may be eligible for an exemption of up to 50% of applicable Regional Development Charges if the projects satisfies a pre-defined number of Niagara's Smart Growth Design Criteria or Leadership in Energy and Environmental Design (LEED) certification.



Niagara Foreign Trade Zone (NFTZ):

NFTZ promotes Niagara as a hub for international trade, helps businesses integrate into foreign markets, and supports business expansion into new markets.

The NFTZ provides streamlined information on the Government of Canada's tax and tariff export-related programs. Some programs include the following:



 The Duty Deferral Program (i.e. Duty Relief Program, Duty Drawback on Exported Goods, Custom Bonded Warehouse) can be used on their own or combined to develop a solution that meets the unique needs of your business.

- The Export Distribution Centre Program allows companies to purchase products in Canada without paying HST up front on transactions of \$1,000 or more if the products are going to be exported.
- The Exporters of Processing
 Services Program allows businesses
 to improve goods tax-free if those
 goods are foreign-owned and going
 to be exported within four years.

INVESTMENTS & PROJECTS

JARVIS STREET STREETSCAPING

PROJECT – The Town of Fort Erie has engaged in a process to bring improvements to Bridgeburg, most notably on Jarvis Street. The Bridgeburg BIA district is one of five core downtown areas within Fort Erie and is home to over 100 businesses. The land uses are primarily commercial on the ground floor with residential apartments on the upper floors of some buildings. The improvements, estimated at \$4.3 million, will result in a pedestrian-friendly neighbourhood with a reconstructed road and aesthetic enhancements. Also included are wayfinding elements, signature features and additional parking opportunities.



FORT ERIE INTERNATIONAL

ACADEMY (FEIA) – Trade Training offers students an incredible education that prepares them for admission into the world's top universities, with resources specially tailored to the unique needs of international students. As of 2023, the campus is also home to the Canadian Institute of Technology and Trades (CITT) which offers diplomas across the fields in business, finance, management, science & technology for students that are above 16 years old. To better service increased needs from international students, who have different background and dreams, CITT has established a number of pathway and career training programs.

GILMORE LODGE CONSTRUCTION –

CONSTRUCTION – Gilmore Lodge long-term care home is being redeveloped on a 4.87-hectare lot at 200 Garrison Road in Fort Erie. The new Gilmore Lodge redevelopment project will be a three-storey, non-combustible structure that includes 160 long-term care home beds and a Wellness Centre. The new Gilmore Lodge Long-Term Care Home will have a cozy, home-like feeling. Each resident home area

is subdivided into two 16-bed wings, featuring shorter hallways with sitting areas located at the end of each corridor. The design includes features that improve infection control measures and enhances the resident and user experience. Additionally, Hospice Niagara is expanding its services with the addition of a 10-bed facility to be located next to the newly redeveloped Gilmore Lodge long-term-care site. The facility will be a traditional standalone building and is currently in the design process. This project is part of the \$40 million in provincial funding that is being invested in hospice care across Ontario.

NEW BUSINESSES IN

FORT ERIE – Since March 2021, Fort Erie has had over 77 new businesses open in all areas of Town including; Crystal Beach (11), Douglastown (2), Fort Erie including Garrison & Bridgeburg (44), Ridgeway (16), and Stevensville (4). The types of businesses include; retail, food establishments, and professional services.

ABATEMENT TECHNOLOGIES –

Abatement Technologies has been operating in Fort Erie for 76 years. They are currently constructing their new state of the art 100,000 sq. ft. manufacturing facility and global headquarters. The space will leverage innovative manufacturing and production processes in a purpose-built facility designed to support the company's strategic long-term growth plans.



NEW COMMERCIAL

PLAZA - A new commercial development located at 315 Garrison Road, is currently under construction and when completed will be known as the Peace Plaza. This plaza will consist of 13 individual units with a wide variety of uses, and features ample parking spaces to house competitive retail brands.



SILTECH CORPORATION -

Siltech Corporation, a global provider of organo-functional silicone specialties, announced a major expansion of its manufacturing facilities. A new, state-of-the-art 200,000 sq. ft. plant is proposed to be constructed on 33 acres of land in Fort Erie. The plant is expected to open

in late 2024. Siltech Corporation has been in operation since 1996 and has facilities in Toronto and Mississauga.

FRANCHISE OPENINGS - There

have been a number of franchised commercial businesses opening in Fort Erie in the last few years. Ranging from food services to shopping, the franchises include; Winners, Taco Bell, Starbucks, A&W, Arby's, Domino's Pizza, and Burrito Guyz. The increasing interest in franchises demonstrates investor confidence in Fort Erie, along with the environment to support their corporations.

17

BUILDING PERMITS ISSUED AND TOTAL VALUE (NEW BUILDS ONLY)					
YEAR	TYPE OF BUILDING PERMIT	# OF PERMITS ISSUED	TOTAL BUILDING PERMIT VALUE		
2022 *As of October 10, 2022	Residential	204	\$106,056,632		
	Commercial	3	\$3,820,000		
	Industrial	11	\$15,826,703		
	Institutional	1	\$75,000		
2021	Residential	357	\$162,939,185		
	Commercial	4	\$3,650,730		
	Industrial	4	\$4,320,000		
	Institutional	2	\$65,400,000		
2020	Residential	310	\$124,951,500		
	Commercial	7	\$2,100,000		
	Industrial	3	\$90,000		
	Institutional	4	\$11,450,000		

A Community of Communities

Fort Erie is comprised of many smaller communities which all have their own distinct identity and history.

STEVENSVILLE

Tradition meets industry. Nestled in the northwestern part of the municipality, Stevensville has a strong agricultural community along with a significant industrial zone. The scenic Black Creek, which meanders through Stevensville as it flows into the Niagara River, is often used for kayaking, canoeing or paddle boarding. A number of quaint restaurants and unique stores are in the vicinity of the community's main intersection at Stevensville Road and Main Street.

RIDGEWAY

Ridgeway is a close-knit, tranquil community just to the west of Fort Erie's original town boundary. Its historic downtown along Ridge Road is a magnet for locals and tourists alike, with quaint boutiques, galleries, shops, spas, eateries and other services. It is a historic setting with a modern feel.

RECREATION & TOURISM



HISTORIC BRIDGEBURG

Well before the Peace Bridge, there was Bridgeburg Station, which emerged where the International Railway Bridge spans the Niagara River. Fort Erie's downtown was the centre of commercial activity for many decades, and even today it remains a vibrant centre for commerce and professional services, with over 50 businesses.

BLACK CREEK DOUGLASTOWN

Located mid-point between Fort Erie and Niagara Falls and named for the dark creek that meanders through the community, Black Creek was one of the first places to be settled by United Empire Loyalists in the late 1700s. By the mid-1800s, Black Creek had a bustling industrial sector and was a supplier of lumber and grain to Buffalo, NY before the mills were destroyed by a fire in 1886. In the 1950s Black Creek experienced a residential boom when Mr. A. Douglas developed a subdivision which is locally known as Douglastown. Today, Black Creek-Douglastown is a growing community and an oasis for kayaking, canoeing and paddle boarding.

GARRISON ROAD DISTRICT - The Garrison Road District is all about convenience. Named after the original military road in the area, Garrison Road is home to many of Canada's best known retail and restaurant brands that have locations in Fort Erie. Whether you need to fill the fridge, fill a prescription or fill the gas tank, most can be found along this 4km stretch.

CRYSTAL BEACH - Crystal Beach is one of the Niagara region's most popular tourist destinations due to its white sandy beaches, fishing and boating opportunities, and boutique shops and restaurants.



TODOIN FORT ERIE

BAY BEACH IN CRYSTAL BEACH

- Long hailed as one of Fort Erie's most popular tourist destinations, look no further for white sand, clear warm waters, and a relaxing day at the beach. Finish off an afternoon with a cool drink at one of the many restaurant patios nearby. Beach users will be required to purchase a day pass before accessing Bay Beach.

FORT ERIE RACE TRACK - Home to the famous Prince of Wales Stakes. the Fort Erie Race Track has offered the excitement of live thoroughbred racing for 125 years. On many race days the track hosts live music, food trucks, craft beer, a Farmers' Market. arts and crafts vendors and more. Parking and admittance is free.



Fort Erie Race Track

BOATING & FISHING -

Lake Erie and the Niagara River offer extensive boating and fishing opportunities. With eight boat launches and 11 public lake access points, there is no shortage of water activities and entertainment in Fort Erie. Anglers can delight in the abundance of fish. Set your hook for perch, walleye, bass and trout!



Safari Niagara

SAFARI NIAGARA - This 150 acre nature park is home to over 1,000 native and exotic animals, reptiles and birds. The park also features interpretive educational displays, paddleboats, playgrounds, a splash pad, picnic areas and a high ropes course.

RECREATIONAL TRAILS - Fort Erie's recreational trails connect scenic nature. lush farmland, quaint villages, waterfront views and Niagara's diverse regions. Along the way there is no shortage of attractions and places to stop. Walk, jog, bicycle, in-line skate, snow shoe or cross-country ski, the outdoors can be enjoyed year round with Fort Erie's recreational trails!



BOUTIQUE SHOPPING - The streets of Fort Erie's communities are

home décor, gifts and more!

DINING - Tantalize your taste

buds! Choose from fine dining,

outdoor patios or a craft brewery

- you are bound to find tempting

ingredients for creating your own

culinary delights can be found at

weekly Farmers' Markets, from

Erie's communities. The markets

feature the best of renowned

Niagara produce, baked goods,

May to October, within Fort

honey, cheese and more!

fare in Fort Erie. The freshest

quaint cafes, family dining,

lined with a wide selection of unique

boutiques and specialty shops that

feature trendy fashion, thrifty finds,

Friendship Trail



Old Fort Erie

HISTORY – From ancient artifacts dating back 11,000 years to the War of 1812, Fort Erie's deep roots and unique rich heritage are featured at Fort Erie's many museums: Old Fort Erie • Mewinzha Archaeology Gallery • Railway Museum • Ridgeway Battlefield Site • LaFrance Firefighters Museum • Heritage Arts Sports Gallery • Fort Erie Historical Museum

GOLF – There are a variety of golf experiences in Fort Erie. From executive par 3 and practice courses to beautifully manicured resort-style courses, Fort Erie's local clubs offer beginners and enthusiasts alike challenging courses to enjoy and improve their game.



Local Cuisine



Cherry Hill Golf Club

NIAGARA RIVER PARKWAY -

When British Prime Minister, Sir Winston Churchill visited Niagara Falls in 1943, he acknowledged that the Niagara Parkway is the "prettiest Sunday afternoon drive in the world." We couldn't agree more! The Niagara River Parkway is a scenic drive running parallel to the Niagara River. The Niagara River Parkway passes through several villages and attractions along the river, including: Old Fort Erie, Queen Victoria Park, Butterfly Conservatory and Botanical Gardens



Niagara River Parkway



ECONOMIC DEVELOPMENT & TOURISM SERVICES INCLUDE:

Site selection and location analysis

Connections to business resources and incentives

Customized economic data and research

Due diligence support and advocacy

Facilitating networking opportunities

Strategic matchmaking



CONTACT INFORMATION

Phone:

(905) 871-1600

Email:

edts@forterie.ca

Website:

www.forterie.ca

Address:

1 Municipal Centre Drive, Fort Erie, Ontario, L2A 2S6

In partnership with
Niagara Region Economic Development

